# NEW FOREST NATIONAL PARK AUTHORITY

# Local Development Framework ANNUAL MONITORING REPORT

2008

December 2008



# **Contents**

			Page Number
	Execut	tive Summary	1
1.	Introdu	uction	2
2.	Nation	al Park profile	5
3.	Local I	Development Scheme	8
4.	Policy	performance	11
	4.1 H	lousing	11
	4.2 E	imployment and the economy	15
	4.3 T	ransport and access	20
	4.4 N	latural and built environment	25
	4.5 C	Community facilities	34
	4.6 P	ollution and public safety	36
	4.7 N	linerals and waste	38
5.	Develo system	ppment of the National Park Authority's monitorins	ng 40
6.	Conclu	usions	42
Арр	endix 1	Summary of Core Output Indicators	43
Арр	endix 2	Schedule of saved policies	44

### **Executive Summary**

The Planning and Compulsory Purchase Act 2004 requires local planning authorities to submit an Annual Monitoring Report to the Secretary of State by 31 December each year. The report should:

- set out progress on Local Development Document preparation against the timetable outlined in the authority's Local Development Scheme;
- assess the extent to which current planning policies are being implemented;
- identify the significant effects of implementing policies in Local Development Documents and whether they are as intended;
- set out whether policies are to be amended or replaced.

This is the third Annual Monitoring Report by the New Forest National Park Authority. It covers the period 1 April 2007 to 31 March 2008.

The Report highlights that a number of milestones, as set out in the National Park Authority's adopted Local Development Scheme, were successfully reached during the monitoring period. This included the consultation on the Core Strategy Issues and Options document. However, several milestones were not reached for a variety of reasons and a revised Local Development Scheme will be published early in 2009 to reflect updated timescales.

In general an analysis of the performance of the current planning policies in the local plans covering the National Park indicates that they are performing well and the Authority is largely achieving the objectives set out in the constituent local plans. However, a number of individual issues have been highlighted which particularly relate to the discrepancies between different policies in the constituent local plans covering the National Park. Particular concerns are the number of planning permissions being allowed on appeal, and the loss of traditional dwellings and the size and design of their replacements. The preparation of the New Forest National Park Plan, a joint Management Plan and Core Strategy / Development Control Policies seeks to address these discrepancies by a set of consistent policies across the whole of the National Park. The Park Plan has recently been subject to public consultation and will be revised following further public and stakeholder involvement in early 2009.

Issues concerning the availability and robustness of some of the data required for this Report have been highlighted at relevant points in the Report. This will be addressed in developing the Authority's monitoring systems.

#### 1 Introduction

- 1.1 The designation of the New Forest National Park was confirmed in March 2005 and the National Park Authority assumed its full planning responsibilities in April 2006. The Authority is responsible for spatial planning, minerals and waste planning, development control and enforcement, and other related regulatory functions within the National Park.
- 1.2 The Planning and Compulsory Purchase Act 2004 requires every local planning authority to produce an Annual Monitoring Report for submission to the Secretary of State by 31 December each year. This should contain information on the implementation of the Local Development Scheme and the extent to which the Policies set out in Local Development Documents are being achieved.
- 1.3 This is the third Annual Monitoring Report produced by the New Forest National Park Authority. The monitoring data set out in this report relate to the year 1 April 2007 to 31 March 2008.
- 1.4 The New Forest National Park covers parts of New Forest District, Test Valley Borough and Salisbury District, including land within the counties of Hampshire and Wiltshire.

# **Development Plan**

- 1.5 During the period of the monitoring report the Development Plan for the National Park comprised the following Structure Plans, Local Plans, Development Plan Documents and Regional Guidance:
  - RPG9: Regional Planning Guidance for the South East
  - Hampshire County Structure Plan Review 1996-2001 (2000)
  - Hampshire, Portsmouth and Southampton Minerals and Waste Local Plan (1998)
  - Wiltshire and Swindon Minerals Local Plan (2001)
  - Wiltshire and Swindon Waste Local Plan (2005)
  - New Forest District Local Plan First Alteration (2005)
  - Test Valley Borough Local Plan (2006)
  - Salisbury District Local Plan (2003)
  - New Forest National Park Authority Statement of Community Involvement (March 2007).
- 1.6 The Development Plan changed during, and since, the monitoring period as further Development Plan Documents have been adopted, primarily the adoption of the Hampshire, Portsmouth, Southampton and New Forest Minerals and Waste Core Strategy. In addition a number of policies in the

Plans listed above have been lost through the 'saved policies' approach, which is explained below. The National Park falls wholly within the South East Region for regional planning purposes, with effect from 18 December 2007.

# Saved policies

- 1.7 The 2004 Planning and Compulsory Purchase Act introduced a new system of development plans. The old system of local plans, structure plans, and minerals and waste plans will eventually be replaced by Regional Spatial Strategies and Local Development Frameworks. As the new style of development plan is gradually introduced, policies from the old style plans will expire unless the Government agrees to save those policies considered necessary. An update of the situation is set out below. The detailed schedule of saved policies is contained in Appendix 1 of this report.
  - Hampshire County Structure Plan (Adopted 2000) Most policies now expired
  - Wiltshire and Swindon Structure Plan (Adopted 2001) No longer in force. (All policies now expired.)
  - New Forest District Local Plan (Adopted 2005) Some policies now expired, more expired in August 2008
  - Test Valley Borough Local Plan (Adopted 2006) All policies remain in force until 2009
  - Salisbury District Local Plan Some policies now expired.
  - Hampshire Minerals and Waste Plan No longer in force. (Entirely replaced by the Hampshire & New Forest National Park Minerals and Waste Core Strategy)
  - Wiltshire and Swindon Minerals Plan (Adopted 2001) No longer in force. Most policies now superseded by Hampshire & New Forest National Park Minerals and Waste Core Strategy.
  - Wiltshire and Swindon Waste Plan (Adopted 2005) Most policies now superseded by Hampshire Minerals and Waste Core Strategy, remainder expired in 2008.

### Format of this report

- 1.8 This report covers the entirety of the National Park and takes as its starting point the objectives in the three local plans of New Forest District, Test Valley Borough and Salisbury District in place during the monitoring period. A number of statutory core output indicators and local indicators are used to assess the performance of the three plans' policies.
- 1.9 In establishing a set of indicators, particular regard has been given to the mandatory set of local development framework core output indicators established by the Office of the Deputy Prime Minister in the Good Practice

Guide 'Local development Framework Monitoring' (2005) and as amended by an Update publication No. 1/2005, and subsequently Update No. 2/2008. Whilst it is recognised by the Government that local authorities may not be able to provide an immediate return on all of these indicators, the intention is that work towards meeting this goal should be progressed.

1.10 Any comments and queries on this Monitoring Report should be addressed to the policy and plans team at the National Park Authority:

Policy and Plans Team New Forest National Park Authority South Efford House Milford Road Lymington SO41 0JD

Tel: 01590 646673

email: policyandplans@newforestnpa.gov.uk

# 2 National Park profile

- 2.1 The New Forest covers a geographical area of 56,658 hectares. It includes the Open Forest, which most people identify as the heart of the Forest, together with a wider area of enclosed farmlands. The handful of large villages house the majority of the population of around 34,000 people. Much of the area is sparsely populated, with villages and hamlets set in countryside of exceptional quality and natural beauty. Traditional land management, such as the ancient system of commoning, is still practised in much of the Forest, and the cultural landscape and natural habitats are recognised to be of international importance.
- 2.2 However, the National Park is fringed by the expanding residential and industrial areas of the Bournemouth / Poole / Christchurch and Southampton / Portsmouth conurbations, creating continual pressure for new development. It is easily reached by road from centres of population locally, and throughout southern England and attracts large numbers of visitors each year, with associated traffic problems and damage to the more fragile habitats.
- 2.3 The table below gives a more detailed profile of the National Park and sets the context for the core output and local indicators set out in the policy performance chapter.

Topic	Figure for New Forest National Park	Data Sources
Total area	56,658 ha (571 km²)	New Forest National Park Authority
National Park Area within		
New Forest District	53,197 ha (532 km²)(93.9%)	New Forest National Park
Salisbury District	3,018 ha (30 km <sup>2</sup> ) (5.3%)	Authority; New Forest District
Test Valley Borough	442 ha (4 km²) (0.8%)	
Number of parishes and towns	37	New Forest National Park
wholly or partly within the Park		Authority
Crown lands (managed by the	25,825 ha (258 km²)	Forest Enterprise, 2006
Forestry Commission)		
Perambulation <sup>1</sup>	38,000 ha (all but a very	Countryside Agency, 2000
	small area within the Park)	
Population	Number / percentage	
Total population	34,677	Mid-Year Population
		Estimates, 2006 (ONS)
Population within New Forest	31,772	Mid-Year Population
District		Estimates, 2006 (ONS)
Population within Salisbury	2,533	Mid-Year Population
District		Estimates, 2006 (ONS)

\_

Land within cattle grids – common rights exercised on unenclosed land

Population within Test Valley	372	Mid-Year Population Estimates, 2006 (ONS)
Number of settlements with population of 3,000 or more	3	New Forest District Council, 2004
Natural Habitats /	Area / Percentage	
Designations	(======================================	
Sites of Special Scientific Interest	32,189 ha (56.4% of NP)	Hampshire Biodiversity Information Centre, 2008
Natura 2000 sites <sup>2</sup>	31,887 ha (56% of NP)	English Nature, 2004
National Nature Reserves	1,199 ha	Hampshire Biodiversity Information Centre, 2008
Local Nature Reserves	410 ha	Hampshire Biodiversity Information Centre, 2008
Sites of Importance for Nature Conversation (SINCs) and County Wildlife Sites	2,898 ha (on 331 sites)	Hampshire Biodiversity Information Centre, 2008
Total area of woodland (sites of 2 hectares or more)	22,379 ha	Forestry Commission, 2004
Area of unenclosed Crown Land and Ornamental Woodlands	3,671 ha	Tubbs, 2001
Area of Crown Land Inclosure woodland	8,500 ha	Forestry Commission, FE, 2003
Area of Open Forest habitats (woodland, heathland, mire and grassland open to common grazing)	19,692 ha	Forest Enterprise, 2003
Length of hedgerows	2,402 km	Hampshire Biodiversity
(Hampshire only)		Information Centre
Length of coastline	42 km	Hampshire County Council
Coastal cliff and foreshore (above mean low water)	891 ha	New Forest District Council
Length of water courses	5,866 km	Environment Agency
Area of farmland	13,481 ha	Defra Census, 2006 June
Number of practising commoners	562	Verderers of the New Forest, 2006
Numbers of stock depastured on the Open Forest	7,363	Verderers of the New Forest, 2007
Cultural Heritage	Number	
Scheduled Ancient Monuments	61	New Forest National Park Authority
Conservation areas	19 (16 wholly and 3 partly)	New Forest National Park Authority
Listed buildings	614	New Forest National Park Authority
Historic Parks and Gardens on English Heritage Register	7 (all in New Forest District)	English Heritage

<sup>-</sup>

Sites of European importance – all area also Sites of Special Scientific Interest

Recreation and Access	Number / percentage	
Public footpaths	235 km	
Public Bridleways	57 km	Wiltshire and Hampshire
Other public rights of way	18 km	County Councils
Waymarked cycle routes	226 km	New Forest National Park Authority
Land with open public access	>27,000 ha	New Forest National Park Authority
Visitor days	13.5 million	Tourism South East, 2005

# 3 Local Development Scheme

3.1 The Authority's Local Development Scheme is a publicly available programme identifying which local development documents will be produced, and when. The first Local Development Scheme (LDS) for the New Forest National Park Authority was submitted to Government on 18 January 2007 and formally brought into effect on 23 February 2007. A revised LDS has been prepared by the Authority for submission to Government in early 2009.

### **Progress against Local Development Scheme milestones**

3.2 Through the Annual Monitoring Report Local Planning Authorities are required to assess whether significant milestones in the preparation of various documents in the Local Development Scheme have been reached. The Authority's Local Development Scheme was adopted in February 2007 but is out of date on a number of issues where the timescale or nature of documents has changed, due to a variety of reasons.

### Core Strategy Development Plan Document

- 3.3 The National Park Authority is preparing a joint Management Plan and Core Strategy / Development Control Policies (The National Park Plan) for the whole of the National Park. The adopted LDS indicated that the Authority would be undertaking consultation on a pre-Submission / preferred options document towards the end of 2007. This was actually undertaken in the summer of 2008, and the high level of responses received to that consultation will affect the later stages of the timetable for the National Park Plan (the Core Strategy).
- 3.4 The following elements of the evidence base have been undertaken or are in progress:
  - Urban Capacity Assessment completed
  - Central Hampshire and New Forest Strategic Housing Market Assessment completed
  - Hampshire Gypsy and Traveller Accommodation Assessment completed
  - Travelling Showpeople Assessment completed
  - New Forest District and New Forest National Park Sustainability Appraisal Scoping Report completed
  - Habitats Regulations Assessment completed
  - Strategic Flood Risk Assessment completed
  - Footprint Ecology Report completed

- New Forest District Town Centre Strategy completed
- PPG17 Sport, Recreation and Open Space Study completed
- Business Needs Survey 2005 completed
- Future Matters (Issues and Options consultation document)
   Consultation Responses Report completed.

Development Control Policies Development Plan Document

3.5 The Development Control Policies have now been included within the National Park Plan and therefore this document will be deleted from the forthcoming revision of the Local Development Scheme.

Sites and Designations Development Plan Document

3.6 The Authority has reached the milestone set out in the Local Development Scheme of the commencement of the document in terms of collecting data and establishing the evidence base.

Hampshire and New Forest National Park Minerals and Waste Core Strategy Development Plan Document

3.7 The National Park Authority successfully reached all the key milestones for the Minerals and Waste Core Strategy, as set out in the Authority's Local Development Scheme. The New Forest National Park Authority adopted the Minerals and Waste Core Strategy on 28 June 2007, one month ahead of that stated in the Local Development Scheme (as there was no Authority meeting in July 2007). This document supersedes policies in the Hampshire, Portsmouth and Southampton Local Plan, Wiltshire and Swindon Minerals Local Plan, and Wiltshire and Swindon Waste Local Plan. This development plan document was the subject of a legal challenge by Associated British Ports in relation to its treatment of land at Dibden Bay, and the consideration of need for a crushed rock facility. The legal challenge was partially successful, resulting in a number of policies and text in the Core Strategy being quashed. An early partial review of the Core Strategy is planned.

Hampshire and New Forest National Park Waste Management Plan Development Plan Document

3.8 The Regulation 25 Issues and Options consultation document was published in September 2006 with a further period of informal consultation on an amended issues and options document in May 2007. However, it has been necessary to undertake more work in preparing the preferred Options document and consequently the timescale for the Regulation 26 consultation has slipped. Work on the Waste Plan is currently deferred pending work on the early review of the adopted Minerals and Waste Core

Strategy. This will be set out in a forthcoming revised Local Development Scheme.

Hampshire and New Forest National Park Minerals Plan Development Plan Document

3.9 The Regulation 25 Issues and Options consultation document was published in September 2006 with a further period of informal consultation on an amended issues and options document in May 2007. The Regulation 26 consultation document was published for public consultation on 31 October 2007 for a period of six weeks. The Minerals Plan Submission document is deferred pending work on an early review of the adopted Minerals and Waste Core Strategy.

Design in the National Park Supplementary Plan Document

3.10 The SPD is in the pre-production stages but the consultation has not yet been undertaken, as set out in the LDS. This will be updated in a forthcoming revision of the Authority's Local Development Scheme.

Input to Regional Spatial Strategies

3.11 The New Forest National Park Authority is a Section 4(4) Authority under the 2004 Planning and Compulsory Purchase Act. This requires regional planning bodies, namely the South East England and South West England Regional Assemblies, to seek the advice of a number of bodies, including a national park authority, in undertaking their regional planning responsibilities. During the monitoring period New Forest National Park was involved in responding to the both the South East and South West draft Regional Spatial Strategies.

South East Regional Spatial Strategy

3.12 Following on from receipt of the Panel's Report on the South East Plan the Secretary of State's Proposed Changes to the draft Regional Spatial Strategy for the South East of England were published on 17 July 2008. Consultation on the document ended on 24 October 2008, and it is anticipated that the final version will be published in the New Year.

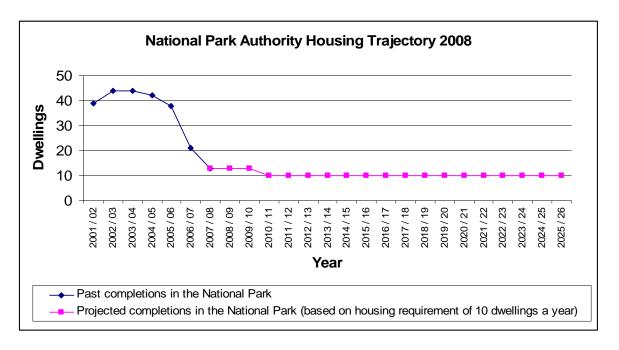
South West Regional Spatial Strategy

3.13 Following on from receipt of the Panel's Report on the South West Regional Spatial Strategy the Secretary of State's Proposed Changes to the draft Regional Spatial Strategy for the South West of England were published on 22 July 2008. Consultation on the document ended on 24 October 2008, and it is anticipated that the final version will be published early in 2009.

# 4 Policy Performance

# 4.1 Housing

Local Plan Objective	Core Output Indicator	<b>Local Indicator</b>	Policies
New Forest District Local Plan			
Objective 14 Housing provision	H1 Plan period and housing		NFDC
To meet the Structure Plan requirement to	targets		
provide for 5480 dwellings between April			
1996 and March 2011, and to identify	H2(a) Net additional		
additional 'reserve' provision for 500	dwellings – in previous		SDC
dwellings, while minimising the need to	years		H1
release greenfield sites for development.			HA2
Salisbury District Local Plan –	H2(b) Net additional		HA3
Housing	dwellings - for the reporting		HA4
To provide sufficient land for new	year		
housing development in the District to			
meet housing needs in the District and	H2(c) Net additional		
Structure Plan requirements in a manner	dwellings – in future years		TVBC
which seeks to ensure a sustainable			SET03
pattern of development by concentrating	H2(d) Managed delivery		SET11-
development in Salisbury, Amesbury and	target		13
a limited number of the larger			
settlements, whilst providing scope for	H3 New and converted		
limited development in other villages	dwellings – on previously		
within an overall context of protecting the	developed land		
natural environment and historic fabric of			
the area.		% of new	
Test Valley Borough Local Plan -		dwellings	
Respecting the environment (Chapter		completed at	
3)		(i) <30 dwlgs	
To shape the settlement pattern by		per ha	
concentrating new development in and		(ii) 30-50 dwlgs	
around existing built-up areas and		per ha	
protecting the countryside from		>50 dwlgs per	
inappropriate development.		ha	
New Forest District Local Plan			NFDC
Objective 15 Housing needs	H4 Net additional pitches		AH1 AH2
To address the current imbalance in the	(Gypsy and Traveller)		7 7 12
housing stock in the District by increasing			SDC
the supply of smaller one and two	<b>H5</b> Gross affordable		H25 H26
bedroom dwellings, and to make best use	housing completions		H34,
of available resources to maximise the			HA3
provision of "affordable" housing to meet			
local needs.			

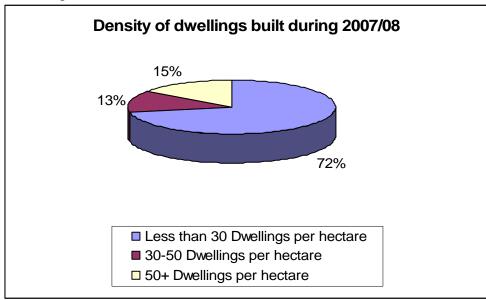


- 4.1.1 As they were prepared before the National Park became the planning authority for the area the constituent local plans covering the National Park have individual housing requirements, which do not identify a separate element for the National Park. Any housing completions in the National Park would contribute to those local plan housing requirements. However, the South East Regional Spatial Strategy (The South East Plan) sets the housing requirements for relevant districts, and will determine whether the National Park has a separate housing requirement from the constituent districts.
- 4.1.2 The Proposed Changes to the South East Plan set out a figure of 220 dwellings for the National Park over the period 2006 to 2026, equating to 11 dwellings a year. The New Forest National Park Plan identifies a likely estimate of housing completions of 10 dwellings a year, and this forms the basis for the housing trajectory above.

New and converted dwellings on previously developed land (Core Output Indicator H3)

4.1.3 During the period of this Annual Monitoring Report a net total of 13 dwellings were completed, which were all built on previously developed land. This is significantly over the target of 60% set by Government in Planning Policy Statement 3 on Housing. This compares to the total of 81% shown during last years monitoring report period.

# Housing densities



Source: Hampshire County Council

- 4.1.4 Planning Policy Statement 3 on Housing advises that Local Authorities should aim for an indicative 30 dwellings per hectare where the respective local plan does not contain a density policy. The chart above indicates that the Authority achieved that level or above on just under a third of all dwellings built during the monitoring period. This figure is largely based on gross data.
- 4.1.5 A high proportion of dwellings built in the National Park were built at a lower density due to the high proportion of individual dwellings granted permission, particularly replacement dwellings.

Gross affordable housing completions (Core Output Indicator H5)

- 4.1.6 There were no affordable dwellings built in the New Forest National Park during 2007/08.
- 4.1.7 The Commoners' Dwelling Scheme was transferred to the Authority in the autumn. Further applications are being developed.

Net additional pitches (Gypsy and Traveller) (Core Output Indicator H4)

4.1.8 No data is currently available on this issue.

Housing quality – Building for Life Assessments (Core Output Indicator H6)

4.1.9 No data is currently available on this issue.

# Performance of Local Plans housing policies

- 4.1.10 The existing local plan housing policies are generally being implemented successfully, with particular regard to development on brownfield land. However, no affordable dwellings were built during the monitoring period and a high level of local housing need continues to exist.
- 4.1.11 There is currently a degree of inconsistency between policies in the three local plans covering the Park, particularly on affordable housing policies. It is desirable that a consistent set of policies is applied throughout the National Park. The Authority's National Park Plan includes a limited number of development control policies, and has recently been the subject of public consultation. The proposed approach to housing provision is to emphasise the need for affordable housing with limited open market housing allowed where it supports the viability of the affordable housing.

# 4.2 Employment and the economy

Objective	Core Output Indicator	Local Indicator	Policies
New Forest District Local Plan Objective 3: Town Centres To enhance the attraction of town centres in the District.	BD4 Total amount	■ retail	NFDC n/a
Salisbury District Local Plan - Shopping To enhance the quality of retail facilities within the District by sustaining the position of Salisbury as a sub-regional centre and encouraging the provision of needed facilities in other settlements.	of floorspace for 'town centre' uses Not applicable to the National Park as there are no defined town centres	floorspace permitted in defined New Forest villages	<b>SDC</b> S3 S9, S11
New Forest District Local Plan Objective 20 Shopping To support and initiate measures to improve the quality and, where appropriate, quantity of shopping and service facilities available in both town centres and local shops; and to resist proposals which would adversely affect the vitality and viability of existing centres.			TVBC ESN18
New Forest District Local Plan Objective 16 Employment To provide for the employment needs of the District's resident population by encouraging economic activity and job opportunities, principally in the main towns.	BD1 Total amount of additional employment floorspace - by type		NFDC
New Forest District Local Plan Objective 17 Local businesses To cater for the development needs of businesses already in the District and to encourage new small firms, where this	of employment floorspace on previously developed land – by type		SDC E16, E17, (E19, E21) HA5, HA6
does not result in unacceptable environmental consequences or add unacceptably to pressures on the New Forest.			TVBC ESN 15 ESN 18 ESN 20

Test Valley Borough Local Plan Meeting the needs of the community (Chapter 6) To meet the needs for housing, employment, community facilities, tourism and infrastructure in ways that support viable communities, maintain a robust local economy and maintain the high quality environment of the  Salisbury District Local Plan - Employment To encourage a diverse and healthy economy by providing opportunities for a range of employment activities through concentrating major development in Salisbury and Amesbury, promoting sites in other larger settlements where new housing is proposed and providing scope for local employment in the more rural			
New Forest District Local Plan Objective 18 Employment sites To provide for a reasonable range of types and sizes of sites, in accordance with Structure Plan policies.	BD3 Employment land available - by type		NF-B6 CO-B5 SDC E16, E17
New Forest District Local Plan Objective 19 Rural economy To assist in the maintenance of the economy in rural areas by providing for diversification of rural economic activities and alternative employment opportunities in the countryside, where not in conflict with environmental constraints.		<ul> <li>Forest /         agriculture related         business start-ups         numbers of         practising         commoners</li> </ul>	NF-B2
New Forest District Local Plan Objective 21 Tourism To support a viable and prosperous tourist industry, to the continued benefit of the local economy, while ensuring that the interests of the environment, in particular the New Forest and the undeveloped coast, are safeguarded and protected.		<ul> <li>Value to local economy</li> <li>tourism related jobs</li> <li>visitor bedspaces</li> <li>visitor numbers</li> <li>visitor transport facilities</li> </ul>	NFDC NF-TM1 to NF-TM11 CO-TM1 to CO-TM9 TVBC ESN 26-29

Town centre uses (Core Output Indicator BD4)

4.2.1 There are no defined town centres within the local plans covering the National Park, and consequently there has been no development in defined town centres. However, the New Forest District Local Plan identifies four of the larger settlements in the National Park (Lyndhurst, Brockenhurst, Ashurst and Sway) to be the focus of development, including retail development. There has been little retail development completed in the National Park during the monitoring period, mainly comprising farm shops and re-use of redundant rural buildings outside the defined New Forest villages.

Employment Land provision and availability

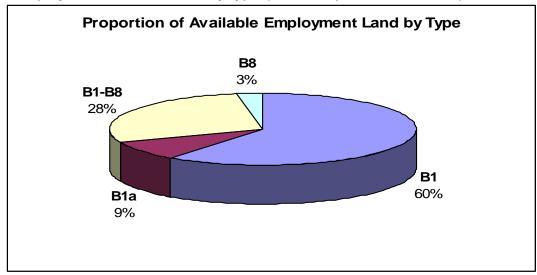
4.2.2 The New Forest District Local Plan and Salisbury District Local Plan both put an emphasis on encouraging economic activity primarily in the main urban areas. There are no defined towns or relevant site specific allocations in the three local plans covering the National Park, but the New Forest District Local Plan identifies four of the larger settlements within the National Park (Lyndhurst, Brockenhurst, Ashurst and Sway) which should be the focus of any employment development. An analysis of available land indicates that there are a number of extant unimplemented planning permissions in these and a number of other smaller villages in the National Park, such as Beaulieu and Bransgore. This is largely based on the re-use of redundant farm buildings.

Employment development by type (Core Output Indicator BD1) Employment development on previously developed land (Core Output Indicator BD2)

4.2.3 During the monitoring period a total of 299m<sup>2</sup> of employment floorspace was completed within the National Park. This is broken down as follows:

Use Class Type	B1	B2	B8
Amount	0	0	299m <sup>2</sup>
% on previously developed land	-	-	100%
% on greenfield land	-	-	-

Employment land available by type (Core Output Indicator BD3)



Source: Hampshire County Council

- 4.2.4 The levels of available employment land within the National Park, as shown on the above pie chart, is based solely on unimplemented planning permissions, as there are no site specific allocations within any of the three constituent local plans.
- 4.2.5 The pie chart above indicates that there is land available for a range of business uses, as required by planning guidance, which totals 2625m<sup>2</sup>. This does not take into account the commercial viability of such sites. This will need to be assessed in reviewing the employment policies as part of the Local Development Framework.

#### Unemployment

- 4.2.6 The unemployment rate for New Forest District during the monitoring period fluctuated between 0.7 and 0.9% of the economically active population, compared to 0.9–1.1 % for Hampshire, 1.2-1.5% for the South East region and 2.1-2.4% for England and Wales. These figures are lower than last years monitoring period. The New Forest district figure includes relatively high figures for a number of individual wards of the main urban areas in the District, including Lymington, Totton and Marchwood. In comparison, several of the wards within the National Park have an unemployment rate slightly less than that for the District.
- 4.2.7 Levels of unemployment in New Forest District have been consistently low over recent years, and have not risen above 1.1% in the last five years. On balance it can be seen that the current economic and employment policies for the National Park do not need to be reviewed to address general unemployment issues.

# Rural economy

- 4.2.8 Defra's agricultural survey of June 2007 estimates that there were 421 farms in the National Park, over half of which are less than 5 hectares in size. The total agricultural workforce is 952 people, including full-time, part-time or casual workers.
- 4.2.9 Over 38,000 hectares of the National Park is covered by the 'Perambulation' within which commoners' rights apply and animals can roam freely where the land is unenclosed. A total of 562 practising commoners was recorded in 2006 by the New Forest Verderers.

#### **Tourism**

- 4.2.10 Tourism is one of the principal drivers of the rural economy in the National Park. There are approximately 2,450 jobs sustained directly and indirectly by visitor activity in the New Forest (Tourism South East Survey, 2005). Around 13.5 million visits take place in the National Park each year. This results in an estimated total of £72 million per annum being spent locally from leisure visits to the National Park (Tourism South East Survey, 2005).
- 4.2.11 There are around 20,500 bed spaces in self catering accommodation, with a further 4,500 bed spaces in hotels and guest houses across the National Park (Tourism South East Survey 2005).

#### Performance of employment policies and need for review

4.2.12 Current local plan policies on employment and the economy are generally working successfully, as far as the current levels of monitoring indicates. However, the plan policies are largely aimed at urban areas, and the draft policies in the New Forest National Park Plan place greater emphasis on the importance of the rural economy which is fundamental to the National Park.

# 4.3 Transport and access

Objective 22 Transport schemes To provide for transport schemes in accordance with Structure Plan policies.  New Forest District Local Plan Objective 23 Reduce dependence on the car by maintaining and, where practicable, enhancing and encouraging the use of alternative transport, walking and cycling; and through land use policies.  Test Valley Borough Local Plan Enhancing the quality of life (Chapter 7) To achieve a pattern of land use and a network of transport links that reduce the overall need to travel through the	FDC W-T1 W-T2
To provide for transport schemes in accordance with Structure Plan policies.  New Forest District Local Plan Objective 23 Reduce dependence on the car To reduce dependence on the car by maintaining and, where practicable, enhancing and encouraging the use of alternative transport modes, including public transport, walking and cycling; and through land use policies.  Test Valley Borough Local Plan Enhancing the quality of life (Chapter 7) To achieve a pattern of land use and a network of transport links that reduce the overall need to travel through the	
To provide for transport schemes in accordance with Structure Plan policies.  New Forest District Local Plan Objective 23 Reduce dependence on the car To reduce dependence on the car by maintaining and, where practicable, enhancing and encouraging the use of alternative transport modes, including public transport, walking and cycling; and through land use policies.  Test Valley Borough Local Plan Enhancing the quality of life (Chapter 7) To achieve a pattern of land use and a network of transport links that reduce the overall need to travel through the	\//_T2
New Forest District Local Plan Objective 23 Reduce dependence on the car To reduce dependence on the car by maintaining and, where practicable, enhancing and encouraging the use of alternative transport modes, including public transport, walking and cycling; and through land use policies.  Test Valley Borough Local Plan Enhancing the quality of life (Chapter 7) To achieve a pattern of land use and a network of transport links that reduce the overall need to travel through the	V V - I Z
New Forest District Local Plan Objective 23 Reduce dependence on the car To reduce dependence on the car by maintaining and, where practicable, enhancing and encouraging the use of alternative transport modes, including public transport, walking and cycling; and through land use policies.  Test Valley Borough Local Plan Enhancing the quality of life (Chapter 7) To achieve a pattern of land use and a network of transport links that reduce the overall need to travel through the	
New Forest District Local Plan Objective 23 Reduce dependence on the car To reduce dependence on the car by maintaining and, where practicable, enhancing and encouraging the use of alternative transport modes, including public transport, walking and cycling; and through land use policies.  Test Valley Borough Local Plan Enhancing the quality of life (Chapter 7) To achieve a pattern of land use and a network of transport links that reduce the overall need to travel through the	
Objective 23 Reduce dependence on the car by To reduce dependence on the car by maintaining and, where practicable, enhancing and encouraging the use of alternative transport modes, including public transport, walking and cycling; and through land use policies.  Test Valley Borough Local Plan Enhancing the quality of life (Chapter 7) To achieve a pattern of land use and a network of transport links that reduce the overall need to travel through the  Dividual Service	
the car To reduce dependence on the car by maintaining and, where practicable, enhancing and encouraging the use of alternative transport modes, including public transport, walking and cycling; and through land use policies.  Test Valley Borough Local Plan Enhancing the quality of life (Chapter 7) To achieve a pattern of land use and a network of transport links that reduce the overall need to travel through the  use of different modes  new public transport routes / facilities  The length of journeys to	FDC
the car To reduce dependence on the car by maintaining and, where practicable, enhancing and encouraging the use of alternative transport modes, including public transport, walking and cycling; and through land use policies.  Test Valley Borough Local Plan Enhancing the quality of life (Chapter 7) To achieve a pattern of land use and a network of transport links that reduce the overall need to travel through the  use of different modes  new public transport routes / facilities  The length of journeys to	W-T5
maintaining and, where practicable, enhancing and encouraging the use of alternative transport modes, including public transport, walking and cycling; and through land use policies.  Test Valley Borough Local Plan Enhancing the quality of life (Chapter 7) To achieve a pattern of land use and a network of transport links that reduce the overall need to travel through the  use of different modes  new public transport routes / facilities  TV facilities  TR length of journeys to	W-T7
maintaining and, where practicable, enhancing and encouraging the use of alternative transport modes, including public transport, walking and cycling; and through land use policies.  Test Valley Borough Local Plan Enhancing the quality of life (Chapter 7) To achieve a pattern of land use and a network of transport links that reduce the overall need to travel through the  use of different modes  new public transport routes / facilities  TV facilities  TR length of journeys to	
enhancing and encouraging the use of alternative transport modes, including public transport, walking and cycling; and through land use policies.  Test Valley Borough Local Plan Enhancing the quality of life (Chapter 7) To achieve a pattern of land use and a network of transport links that reduce the overall need to travel through the  modes  new public transport routes / facilities  To achieve a pattern of land use and a network of transport links that reduce the overall need to travel through the	
alternative transport modes, including public transport, walking and cycling; and through land use policies.  Test Valley Borough Local Plan Enhancing the quality of life (Chapter 7) To achieve a pattern of land use and a network of transport links that reduce the overall need to travel through the  new public transport routes / facilities  To achieve a pattern of land use and a length of journeys to	
public transport, walking and cycling; and through land use policies.  Test Valley Borough Local Plan Enhancing the quality of life (Chapter 7) To achieve a pattern of land use and a network of transport links that reduce the overall need to travel through the  new public transport routes / facilities  To achieve a pattern of land use and a length of journeys to	
through land use policies.  Test Valley Borough Local Plan Enhancing the quality of life (Chapter 7) To achieve a pattern of land use and a network of transport links that reduce the overall need to travel through the  transport routes / facilities TR	
Test Valley Borough Local Plan Enhancing the quality of life (Chapter 7) To achieve a pattern of land use and a network of transport links that reduce the overall need to travel through the  routes / facilities TR TR I length of journeys to	
Enhancing the quality of life (Chapter 7)  To achieve a pattern of land use and a network of transport links that reduce the overall need to travel through the  facilities  TR  TR  TR  TR  ignorphises  ignorphises  TR  TR  TR  ignorphises  TR  TR  TR  TR  TR  TR  TR  TR  TR  T	VBC
To achieve a pattern of land use and a network of transport links that reduce the overall need to travel through the	RA01-
network of transport links that reduce the overall need to travel through the	RA04
overall need to travel through the journeys to	RA09
location and design of development and work	
by encouraging the use of alternatives to	
the car.	
Salisbury District Local Plan - traffic on road	
	DC
·	R1-7
and land use strategy for the District in	
partnership with the County Council,	
which minimises the need to travel,	
reduces reliance on the private vehicle	
and encourages the use of	
environmentally friendly modes of	
transport such as public transport, walking	
and cycling whilst providing good	
accessibility and promoting economic	
vitality within the District.	
·	FDC
	W-T6
	W-T9
transport, particularly in relation to major	
	DC
	R11
	FDC
	. 20
To improve road safety, especially for injury / deaths	W-T8
	W-T8
Forest stock	W-T8 <b>DC</b> R15

# Transport schemes

4.3.1 The New Forest District Local Plan identifies one transport scheme that is partially within the National Park. This is for improvements to the A326 between Dibden and the Totton Western Bypass. This has not yet been implemented by Hampshire County Council.

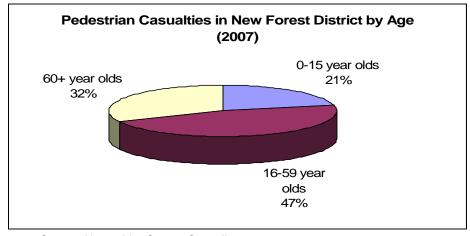
Reducing dependence on the car

4.3.2 An initiative that continues to be promoted during the monitoring period, by the New Forest National Park Authority and other partner organisations, is the New Forest Tour Bus which promotes car-free tourism throughout the National Park by providing an alternative more sustainable transport option for visitors and local people wishing to travel around the Forest. It operates an hourly service and serves Hythe, Lyndhurst, Brockenhurst, Beaulieu and Exbury. It also provides integration with South West Trains from London and Bournemouth at Brockenhurst and Beaulieu Road Stations and at Lymington Pier. Some 9879 passenger journeys were recorded in 2007, which represents a rise of 863 over the previous year.

# Transport impacts

4.3.3 A significant transport impact identified by a number of communities over recent years has been the amount of heavy commercial vehicles using the unfenced roads in the northern part of the National Park. Reducing the impact of such vehicles through the New Forest, especially the National Park is set out in both the Hampshire and Wiltshire Local Transport Plans. A weight restriction on such vehicles using roads bounded by the A338, A36, A31 and M27 in the northern part of the National Park was implemented in 2007. This seeks to reduce heavy commercial vehicle movements, noise and vibrations, verge degradation and animal deaths.

#### Road safety



Source: Hampshire County Council

- 4.3.4 The chart above, using data from Hampshire County Council, highlights that there is a relatively high proportion of younger and older pedestrian casualties. The figure for casualties under the age of 16 has decreased in the last year and is no longer one of the highest in Hampshire. Conversely the amount of pedestrian casualties aged 60 or over is one of the highest in Hampshire, an increase of 8% from last year. However, this is believed to be due in part to the high proportion of elderly living within New Forest District.
- 4.3.5 In addition to human casualties, there is the important issue of animal casualties within the National Park itself. The Verderers record this data to monitor the impact on the livestock of the commoners within the New Forest. The table below indicates that the numbers of animals injured or killed are both on the increase.

	2004	2005	2006	2007
Animals killed	75	79	87	90
Animals injured	87	35	44	38

Source: Verderers of the New Forest

- 4.3.6 The National Park Authority, in conjunction with a number of partner organisations, has put forward a number of new initiatives to help improve levels of road safety both for people and livestock. One of these has been the use of portable Speed Indicator Devices in a number of key hotspots in seven parishes throughout the New Forest. These devices detect and record the speed of approaching vehicles, with the aim of slowing down the speed of traffic.
- 4.3.7 An animal emergency card has also recently been launched by the National Park Authority. These credit-card sized cards aim to help reduce animal accidents overall by raising awareness of the issue of animal casualties and fatalities and telling people what to do in the event of an accident involving an animal. The potential impact of these initiatives will be assessed in future monitoring report.

### Public access and special needs

Objective	Core Output Indicator	Local Indicator	Policies
New Forest District Local Plan - Objective 8 Public access To increase public access to, and enjoyment of, the countryside and coast, within environmental constraints.		<ul> <li>Numbers of public transport routes to New Forest, countryside and coast</li> <li>length / location of footpaths / cycleways / bridleways</li> </ul>	NFDC DW-T10 to DW-T14
New Forest District Local Plan - Objective 10 Special needs To ensure that the special needs of people with impaired or restricted mobility are met.		<ul> <li>Applications refused due to inadequate access provision for disabled people</li> <li>Provision for access to the open forest and visitor attraction within the National Park</li> </ul>	NFDC DW-E15 TVBC TRA07

#### Public access

- 4.3.8 There are 310km of public rights of way within the National Park. This is comprised of 235km of footpaths, 57km of bridleway and 18km of byway/restricted byway. These rights of way are concentrated around the perimeter of the Park and in the villages. Approximately 30% of the National Park is open access land covering around 16,500 hectares. There are some 200km of way-marked cycling routes located largely within the Crown Lands Inclosures.
- 4.3.9 There are no statutory public rights of way on the Open Forest, but there is open access by foot or on horseback.

#### Special needs

4.3.10 Within the New Forest there are a number of way-marked trails and over 100 miles of cycle tracks which are suitable for those using wheelchairs or buggies. Several of the car parks within the National Park have facilities for disabled people. There are no definitive figures on this indicator but the Authority will carry out further monitoring in future years on levels of accessibility for disabled people getting around and enjoying the National Park.

#### Performance of transport and access policies and need for review

4.3.11 Transport policies appear to be working as effectively as possible. In addition the National Park Authority has implemented or supported a

- number of schemes such as the animal accident card and portable speed devices to complement planning policies.
- 4.3.12 The approach to transport issues in the National Park is set out in the National Park Plan and focuses on reducing the impact and dependency on the motor car and potential traffic management measures.

# 4.4 Natural and Built Environment

Objective	Core Output Indicator	Local Indicator	Policies
New Forest District Local Plan Objective 1 The New Forest To give protection of the New Forest highest priority, and to avoid development within or in proximity to the New Forest which will lead to harmful human or animal		<ul> <li>Applications refused due to landscape / impact</li> </ul>	NFDC Part D
pressures on the New Forest, or have any adverse effect on its landscape, ecology or the supply of back-up grazing land.  Salisbury District Local Plan - The New Forest		<ul> <li>Applications refused due to impact on commoning / loss of back</li> </ul>	SDC HA1 to HA16
To maintain and enhance the traditional character of the New Forest through planning policy whilst ensuring the social and economic well-being of all those who live and work in the area.		up grazing land	TVBC ENV06
New Forest District Local Plan Objective 2: The Coast To maintain and improve the environmental quality and character of the District's coast, recognising the need to undertake coast protection and flood defence works.		<ul> <li>Applications refused due to landscape / seascape impact</li> </ul>	NFDC Section 13
New Forest District Local Plan Objective 4 Countryside outside the New Forest To protect the character and appearance of the countryside for its own sake.	Not applicable to the New Forest National Park Authority		
New Forest District Local Plan Objective 5 Landscape To achieve and maintain a high quality landscape in rural and urban areas; and to protect and maintain trees and woodland of high amenity and landscape value.  Salisbury District Local Plan - The Rural and Natural Environment To strike a balance between preserving and enhancing the quality and character		<ul> <li>Applications refused due to landscape / impact</li> <li>applications refused due to impact on trees /</li> </ul>	NFDC DW-E1 DW-E6 E7 E8 DW-E12
of the countryside in terms of the landscape and nature conservation, promoting a healthy, modern and sustainable rural economy, and ensuring a high quality of life for rural communities.		woodland / hedgerows	CN1 to CN24 C1 to C8

New Forest District Local Plan Objective 6 Natural environment To promote biodiversity and protect and enhance wildlife, sites of nature conservation importance, and special geographical and geological features; and to promote public education and understanding of the care and quiet enjoyment of the natural environment.  Test Valley Borough Local Plan -	<b>E2</b> Change in areas of biodiversity importance	<ul> <li>Achievement of Biodiversity Action Plan targets</li> <li>Areas in active management for nature conservation</li> <li>Levels of habitat restoration</li> </ul>	NFDC DW-E36 to E41 SDC C10-C12
Respecting the environment (Chapter 4) To protect and conserve the Borough's natural and built environment, including wildlife, landscapes, natural resources and cultural heritage.		<ul> <li>Applications refused due to impact on nature conservation and biodiversity</li> </ul>	TVBC ENV01 – ENV17
New Forest District Local Plan Objective 7 Built heritage To protect and enhance the archaeological and historic built heritage of the District; ensure that the integrity of buildings and places is respected; and promote public education and understanding of the historic built environment.  Salisbury District Local Plan - Conservation To protect those features, sites and settlements of historical, architectural and archaeological interest which contribute to the District's and the nation's character, whilst ensuring that where new development occurs, it respects and, wherever possible, enhances the environment within which it is located.		<ul> <li>Number and location of listed buildings, conservation areas, archaeological sites &amp; historic landscapes</li> <li>Listed buildings and archaeological sites at risk</li> <li>applications refused for listed building / conservation area / archaeology / historic landscape reasons</li> </ul>	TVBC ENV11- ENV17
New Forest District Local Plan Objective 9 Environmental design To encourage the highest possible standards of design in new development and in environmental improvements; and to provide attractive, stimulating and safe places in which to live, work and play.		<ul> <li>applications refused due to design</li> </ul>	NFDC DW-E1 to DW-E17 DW-C1 NF-E5

Test Valley Borough Local Plan - Enhancing the quality of life (Chapter 8) To enhance the quality of design of the built environment by ensuring that new development is visually attractive, locally distinctive, legible, safe and secure.			
Salisbury District Local Plan - Design To encourage excellence, innovation and creativity in design, in all development proposals, to ensure that schemes are compatible with the scale and character of the local environment in order to enhance the overall quality of the built environment, the attractiveness of the area for investment, economic regeneration and to reinforce civic pride and sense of place for the overall benefit of residents.			
New Forest District Local Plan Objective 13 Energy conservation To encourage energy conservation, including (in appropriate locations) the development of renewable energy sources, and design, layout and building construction which maximise energy efficiency.	E3 Renewable energy generation	<ul> <li>applications refused due to inadequate construction methods / materials</li> <li>% of new homes meeting Eco</li> </ul>	NFDC DW-E4 DW-P3 SDC PS8
		homes standards Number of buildings incorporating energy generating devices	TVBC ESN32

#### The New Forest - overview

- 4.4.1 There remains a concern over the cumulative impact of small–scale development, such as extensions to existing dwellings, within the National Park, and the potential loss of a stock of smaller dwellings.
- 4.4.2 There is particular concern over the loss of traditional dwellings through demolition to facilitate larger, more modern dwellings, and the impact this may have on maintaining local distinctiveness. This is to be addressed in forthcoming Local Development Documents and review of Conservation Areas.

#### The coast

4.4.3 Coastal habitats in the National Park, including salt marsh, shingle, cliff and foreshore, cover around 2,400 hectares. The coastline consists of sheltered intertidal and subtidal mudflats and muddy gravels, as well as extensive areas of saltmarsh and grazing marsh. These habitats are interspersed with shingle beaches and soft cliffs, as well as saline lagoons that are trapped behind seawalls and spits.

#### Landscape

4.4.4 The Authority is currently in the process of preparing a Landscape Strategy for the National Park. This will draw together the policies set out in the constituent local plans covering the National Park. In due course this Strategy will help inform the policies in the Authority's Local Development Framework.

# Changes in priority habitats and species by type

### Priority habitats

- 4.4.5 More than half of the National Park (56% or 31,887 ha) is designated of European or international value for nature conservation. This is significantly higher than any other English National Park.
- 4.4.6 The European designated Natura 2000 sites include three Special Areas of Conservation and three Special Protection Areas. There are also three internationally designated Ramsar sites. All these sites are also designated as Sites of Special Scientific Interest.
- 4.4.7 At the current time it is extremely difficult to identify changes in habitat extent or species status that have occurred solely due to the impact of development, planning agreements etc, especially within a particular year. A map of the boundaries of all completed planning permissions would be required, which showed the actual footprint of each development. Additional information would also be needed for each completed development detailing impact of development, mitigation measures, or restoration / habitat re-creation opportunities in order to predict a net loss or gain in biodiversity. Hampshire County Council is currently developing this more detailed approach, in association with the Hampshire Biodiversity Action Plan Local Authorities Forum. Meanwhile, the available statistics form a baseline of current extent of Biodiversity Action Plan Priority habitats and species populations necessary to report on changes in future years.

- 4.4.8 The full extent of priority habitats is not yet known. Hampshire Biodiversity Information Centre is working to establish the most up to date habitat extent information, particularly with partners through the Hampshire Habitat Survey Programme. In addition, the Centre is currently reclassifying their habitat data and thus the habitat figures for this monitoring period will hardly have changed as all editing has been put on hold since the start of the habitat re-classification.
- 4.4.9 There are some 27,048 hectares of Biodiversity Action Plan priority habitats designated sites within New Forest National Park, together with 15km of chalk rivers. Just over 81% (21,954 hectares) of these habitats are within statutorily designated sites. A further 1,778 hectares of priority habitat lie within locally designated Sites of Importance for Nature Conservation.

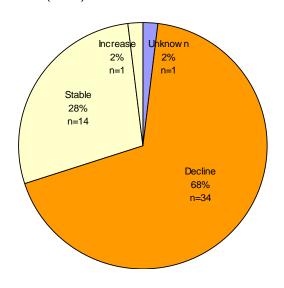
### Priority species

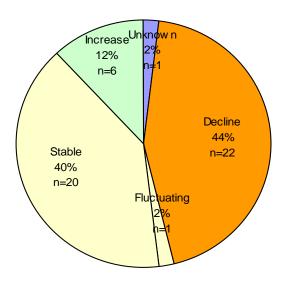
- 4.4.10 There are 493 priority species listed in the Hampshire Biodiversity Action Plan, although 69 of these are considered extinct or else vagrants. It is unrealistic to attempt to report on all priority species, therefore Hampshire Biodiversity Information Centre has identified a suite of 50 Biodiversity Action Plan species which have been chosen because there are good data available, and they are representative of various habitats in Hampshire. Thirty seven of these species are present in the New Forest National Park. There has been minimal change during the monitoring period.
- 4.4.11 The United Kingdom Biodiversity Action Plan List of Priority Species has been revised in 2007, with the number increased from 577 to 1149. The charts overleaf summarise the trends for the representative 50 species in Hampshire.

# Summary of trends for Hampshire's representative 50 BAP priority species

As assessed in Hampshire Biodiversity Action Plan (Vol.2) **2000** 

As assessed October 2008 for trends 1997-2007





Source: Hampshire Biodiversity Information Centre

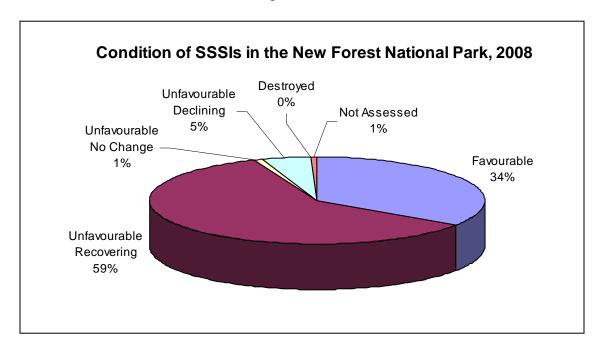
- 4.4.12 The New Forest heaths support important populations of species such as Dartford warbler and nightjar, whilst the mudflats, saltmarshes and other coastal habitats, provide summer breeding areas for various terns and gulls and important winter feeding grounds for brent geese, waders and wildfowl.
- 4.4.13 The Hampshire Biodiversity Action Plan particularly identifies the need for more detailed work on the New Forest. The New Forest National Park Authority is committed to producing a Biodiversity Action Plan for the New Forest, jointly with other partners including New Forest District Council. It is expected that this will be produced in 2009. It will provide an analysis of priorities for biodiversity conservation, spatial opportunities for enhancement and establish an action plan to deliver the necessary responses to the challenges facing biodiversity in the National Park and beyond.
- 4.4.14 There is limited data available for priority habitats and species in the Wiltshire part of the National Park. However, it is considered that they would not be fundamentally different to those for the rest of the National Park. Improving the availability of data relating to this geographical area of the National Park is one of the key areas to develop for future monitoring of nature conservation.

### Change in areas of biodiversity importance (Core Output Indicator E2)

4.4.15 During the monitoring period there have been no changes to the extent of the statutorily designated sites. Hampshire Biodiversity Information Centre has identified three new Sites of Importance for Nature Conservation (totalling 11.79 hectares), with seven amended (-2.96 hectares) and none deleted. This has resulted in a net increase of 8.83 hectares to the area covered by Sites of Importance for Nature Conservation, equating to a change of +0.31% in total area covered over the monitoring period.

# Proportion of nationally important wildlife sites which are in favourable condition

4.4.16 Natural England undertakes assessments of the condition of Sites of Special Scientific Interest. A total of 17 Sites of Special Scientific Interest are designated within the Park covering 32,103 hectares. In 2007, 83% of the area of Sites of Special Scientific Interest was classified as being in favourable or recovering condition, having risen from 64% in 2005. The graph overleaf shows the split of the Sites of Special Scientific Interest area into different condition categories.



4.4.17 The heathland, acid grassland and neutral grassland habitats are generally in a favourable condition due to the continuous history of grazing by commoners' stock. Habitats that are currently in unfavourable condition are, in the main, the Inclosure woodlands, wetlands, rivers and coastal habitats, as a result of past drainage, forestry operations and coastal change.

#### **Built environment**

Built heritage and environmental design

- 4.4.18 New Forest National Park has 214 Scheduled Ancient Monuments which include 281 individual sites. This represents nearly 10% of all scheduled ancient monuments in the south east region. A total of 7 Historic Parks and Gardens within the National Park are included on the register kept by English Heritage. The National Park contains 19 Conservation Areas and 614 listed buildings.
- 4.4.19 The National Park Authority is committed to producing a Cultural Heritage Strategy that will help inform the built heritage and environmental design policies in the National Park Authority's Local Development Framework.
- 4.4.20 The National Park Authority has a target in the Corporate Plan to rescue one 'at risk' Listed Building during 2006 / 2007. During the monitoring period work has been done with a number of 'at risk' buildings, although none has been removed from the register.

# **Energy conservation and renewable energy**

4.4.21 Information is not currently available on the proportion of new dwellings built to eco-homes standard.

Renewable energy generation (Core Output Indicator E3)

4.4.22 During the monitoring period 11 applications for solar panels were granted planning permission. There is currently no information available on the amount of renewable energy generated.

#### Performance of natural and built environment policies and need for review

Natural environment

4.4.23 In general the policies for the natural environment are performing well. In addition the Authority is progressing a number of initiatives to update these policies such as producing a New Forest Biodiversity Action Plan, and a Landscape Strategy, to provide more detail to assist in the implementation of the local plan policies. These documents will in turn inform the review of the policies as part of the work on the Core Strategy and other Development Plan Documents.

#### Built environment

- 4.4.24 The built environment policies are largely working effectively in guarding against inappropriate development.
- 4.4.25 Of particular concern is the loss of traditional dwellings through demolition to facilitate larger, more modern dwellings, and the impact this may have on maintaining local distinctiveness. This will require closer monitoring, and relevant policies will be reviewed as appropriate through the Authority's Local Development Framework. A design Supplementary Planning Document is also being prepared to help applicants and provide more detail on the characteristics of the built heritage of the New Forest.

### Energy conservation

4.4.26 Policies permitting domestic level renewable energy schemes have been successful in facilitating a number of permissions for solar panels. The policies do not require any immediate review, but will be considered as part of the Authority's Local Development Framework.

# 4.5 Community facilities

Objective	Core Output Indicator	Local Indicator	Policies
New Forest District Local Plan Objective 26 Open space To protect and enhance existing open space and increase provision in areas of need.		<ul> <li>Areas of formal / informal open space per head of population by parish</li> <li>community use of school sites</li> <li>open space lost to development</li> </ul>	SDC R2-R3
New Forest District Local Plan Objective 27 Community facilities To enable and encourage the provision of local community and recreation facilities to meet the needs of communities within the District.  Test Valley Borough Local Plan Meeting the needs of the community (Chapter 6) To meet the needs for housing, employment, community facilities, tourism and infrastructure in ways that support viable communities, maintain a robust local economy and maintain the high quality		<ul> <li>Numbers &amp; location of formal recreation facilities</li> <li>numbers and locations of community halls</li> <li>Community facilities lost to development</li> </ul>	NFDC Sections D10 & E8 SDC PS1-PS6 TVBC ESN19 ESN21-24
environment of the Borough.  New Forest District Local Plan Objective 28 Utilities To accommodate essential public utilities to serve the needs of the District's population, within environmental constraints.  Salisbury District Local Plan - Public Services To provide the necessary physical, social and technological infrastructure and services to ensure a high quality of life for the people of Salisbury District.		<ul> <li>Applications for additional utilities infrastructure</li> <li>Areas with access to mobile telecoms and Broadband</li> </ul>	NFDC Sections C11, D11, E9 & F6 SDC G5, PS2, PS3, PS7 TVBC ESN31

#### Open space and recreation facilities

- 4.5.1 There is no information available on the numbers of planning applications refused on the basis of a potential loss of open space.
- 4.5.2 Consultants have undertaken a major study of demand and supply of open space, sport and recreation in New Forest District and National Park. This helped inform the preparation of the National Park Plan and will help inform subsequent development plan documents.

# Community facilities

4.5.3 Approximately 17 applications for a variety of community facilities were granted planning permission during the monitoring period. These largely consisted of extensions or improvements to existing facilities such as the permitted extensions to cricket club pavilions at Burley and Lyndhurst, and several applications for improvements at existing schools.

#### Utilities

4.5.4 A number of planning applications for telecommunications infrastructure were approved during the monitoring period, comprising additional dishes and replacement poles. Planning permission was granted for a sewage treatment pump in Denny Lodge, and a reinforced concrete reservoir at Woodgreen treatment works.

## Performance of community facilities policies and need for review

4.5.5 The number of planning applications granted relating to community facilities indicates that those policies are working as intended in permitting appropriate community facilities throughout the National Park.

# 4.6 Pollution and public safety

Objective	Core Output Indicator	Local Indicator	Policies
New Forest District Local Plan Objective 11 Pollution To protect air and water quality and to reduce the burden of pollution of air, land and water (including noise) by controlling potentially polluting development.	E1 Number of planning permissions granted contrary to Environment Agency advice on water quality	<ul> <li>Areas subject to         Air Quality         Management</li> <li>Transport modes</li> <li>condition of         watercourses &amp;         coastal waters –         from EA data</li> <li>Numbers and         areas of         contaminated         sites</li> </ul>	NFDC DW-E43 DW-E44 DW-E48 SDC G2-G8 TVBC ENV10
New Forest District Local Plan Objective 12 Safety To minimise development which would put people or property at risk and encourage forms of development which would enhance community safety.  Test Valley Borough Local Plan Respecting the environment (Chapter 5) To ensure that proposed development is not at risk from natural or man-made hazards and will not cause or increase the risk of hazards to existing development, human health or the wider environment.	E1 Number of planning permissions granted contrary to Environment Agency advice on flooding or water quality	<ul> <li>Applications refused on community safety</li> <li>Reported crime figures per 1000 population</li> <li>Fear of crime data</li> <li>Applications refused on basis of hazard zones</li> <li>Areas / number of dwellings at risk from fluvial and coastal flooding</li> <li>Areas / numbers of dwellings at risk from coastal erosion</li> </ul>	NFDC DW-E14 DW-E45 to DW-E47 DW-E49 SDC G2-G8 TVBC ENV10

#### **Pollution**

- 4.6.1 The local plans covering the National Park contain policies relating to the control of air, noise, water and light pollution.
- 4.6.2 An Air Quality Management Area has been declared in Lyndhurst, 25 metres either side of the High Street. This is due to the high levels of nitrogen dioxide, resulting from vehicle emissions. This is the only such area within the National Park. Monitoring over the last decade indicate that levels of nitrogen dioxide and sulphur dioxide have been fluctuating, with an increase noted in recent years (although monitoring methods have changed). A finalised Air Quality Action Plan for Lyndhurst has been endorsed by Defra and published. With regard to the traffic related problems in Lyndhurst the options have been ranked according to a cost

benefit analysis undertaken in line with Defra guidance. The two highest ranked options are to enforce the restriction of HGVs using the High Street, and to review signage in Lyndhurst to improve signs directing visitors into Lyndhurst main car park.

Environment Agency advice on water quality and flood defences (Core Output Indicator E1)

4.6.3 The Environment Agency objected to five planning applications during the monitoring period. No planning permissions were granted contrary to the advice of the Environment Agency on either water quality grounds or on the basis of flood risk.

## Public safety

4.6.4 Data on the proportion of planning applications refused on the grounds of public safety is not currently available.

#### Performance of pollution and public safety policies and need for review

- 4.6.5 Monitoring has shown that the policies on pollution and public safety have been effective in addressing relevant issues, and resisting inappropriate development.
- 4.6.6 Whilst monitoring has not shown any need for an imminent review of the policies on pollution and public safety in the National Park, these issues will be addressed through the preparation of the New Forest National Park Plan and subsequent documents.

# 4.7 Minerals and Waste

Objective	Core Output Indicator	Local Indicator	Policies
Hampshire, Portsmouth, Southampton Minerals and Waste Local Plan To provide for an adequate and continuing supply of minerals and in respect of land- won sand and gravel to meet the agreed sub-regional apportionment whilst ensuring the long term maintenance of the character, landscape quality and diversity of	M1 Production of primary land won mineral aggregates No data available		HPSMWLP Policies 1, 6- 13, 16-18, 20, 25-36
Wiltshire and Swindon Minerals Local Plan To strike an appropriate balance between meeting essential human needs and protecting Wiltshire and Swindon's environment especially non-renewable resources including the best and most versatile agricultural land; and the amenity of its residents	M2 Production of secondary and recycled mineral aggregates No data available		WSMLP All policies
Hampshire, Portsmouth, Southampton Minerals and Waste Local Plan To promote the minimisation of waste and to minimise the demands on Hampshire for the disposal of waste  Hampshire, Portsmouth, Southampton Minerals and Waste Local Plan To secure increased use of more environmentally acceptable and sustainable sources of aggregates in place of locally extracted sand and gravel	W1 Capacity of new waste management facilities No data available  W2 Amount of municipal waste arising, and managed by		HPSMWLP Policy 2, 37-42, 44- 53
Wiltshire and Swindon Waste Local Plan To provide a sustainable land-use planning policy framework for waste management in Wiltshire and Swindon, having regard to the Best Practicable Environmental Option, regional self-sufficiency, the proximity principle, the waste hierarchy and the precautionary principle.	management type No data available		WSMLP All policies
Hampshire, Portsmouth, Southampton Minerals and Waste Local Plan To use essential minerals and waste development as a means, where possible, of enhancing the environment of Hampshire particularly by the restoration of sites		Amount of site restoration beneficial to the National Park	HPSMWLP Policy 14

- 4.7.1 Only a few planning applications have been received during the monitoring period for minerals and waste development. These largely relate to existing sites in the National Park, which include a landfill, composting and recycling site at Pound Bottom, and some small-scale mineral extraction sites.
- 4.7.2 The Hampshire and New Forest National Park Minerals and Waste Core Strategy was adopted in June 2007 and provides a set of updated policies from the previous Minerals and Waste Local plans covering the National Park area. These specifically address the National Park and restrict the amount and type of minerals and waste development that will be permitted therein. However, Associated British Ports (ABP) have successfully applied to the High Court to have part of the Core Strategy 'quashed'. An Order has been made that policies S13, S14 and DC18 Wharves and Rail Depots and consequential references are deleted. Thus an early review of the Core Strategy will be undertaken to address this issue.

Production of primary land won mineral aggregates (Core Output Indicator M1)

Production of secondary and recycled mineral aggregates (Core Output Indicator M2)

Capacity of new waste management facilities (Core Output Indicator W1) Amount of municipal waste arising, and managed by management type (Core Output Indicator 6b)

- 4.7.3 The mineral sites operators and waste management operators provide data to Hampshire County Council on the levels of minerals extracted and waste processed.
- 4.7.4 As the mineral extraction sites, and waste management facilities, in the National Park are few there are concerns over the issue of confidentiality of this data, therefore this report has not included any data for the National Park. County-wide figures for this data (including the Wiltshire part of the National Park) are available in a separate document, primarily produced by Hampshire County Council, in conjunction with Portsmouth and Southampton City Councils and the New Forest National Park Authority.

## 5 Development of the National Park Authority's monitoring systems

5.1 As the National Park Authority is still an evolving organisation the monitoring framework is in the process of being developed.

Data availability

In some places in this report it has been highlighted that some data are not currently available for a variety of reasons. One of the more common reasons is that the data are not available separately for the National Park, but may be available on a local authority boundary basis. This is particularly the case where data are obtained from external organisations. In order to facilitate more effective and robust monitoring in future it will be necessary to develop effective partnerships and agreements with these external organisations to ensure that relevant data are collected. This necessitates putting in place systems to facilitate more comprehensive monitoring. This will evolve over time and enable more detailed comparisons to be made.

#### Comparative data

- 5.3 It has not been possible to make comparisons and time series trends analysis as there is a lack of data for the National Park area prior to its designation and the inception of the New Forest National Park Authority as a planning authority. Where data have been collected over recent years it tends to relate to the New Forest Heritage Area or the local authority area. However, this provides a starting point for building up an archive of data and information.
- 5.4 The need to develop the collection of integrated monitoring data relating to the Authority's development control function has been identified and will be a focus for attention over the coming year. A data monitoring officer post is in the process of being created at the National Park Authority to undertake a corporate approach to the collation and management of data. This will assist in establishing a monitoring system in due course.

#### State of the Park Report

5.5 National Park Authorities are required to produce a State of the Park Report, as set out in National Park Management Plan guidance, published by Natural England. This was reiterated in the key recommendations of the Defra Review of English National Park Authorities (2002) which stated that, corporately and individually, national park authorities should continue to take forward work on state of the park indicators as important contributing information to the management of the Parks.

5.6 A State of the Park Report would provide a detailed picture of current conditions of the National Park, and set a baseline for monitoring change in the Park. It would focus on the special qualities of the area and the issues the Management Plan is likely to address. There is overlap between the data needed for the monitoring report, and for the State of the Park Report.

#### 6 Conclusions

- 6.1 This report highlights that progress was made on the development of the National Park Authority's Local Development framework. A number of milestones, as set out in the National Park Authority's Local Development Scheme, were successfully reached during the monitoring period. This included the consultation on the (then Joint) Core Strategy Issues and Options document, and the adoption of the Minerals and Waste Core Strategy.
- 6.2 In general an analysis of the performance of the policies in the local plans covering the National Park indicates that they are performing well and the Authority is largely achieving the objectives set out in the constituent local plans. A number of individual issues have been highlighted which relate to discrepancies between different policies in the constituent local plans covering the National Park. Of particular concern is concern over the size and design of replacement dwellings. These issues will be addressed in the draft New Forest National Park Plan which is a joint Management Plan. Core Strategy and Development Control Policies. These draft policies have recently been subject to public consultation following several stakeholder workshops. The document will be reviewed in light of representations made, and the core strategy element will be subject to an examination. Once adopted the National Park Plan will provide a consistent set of policies across the whole of the National Park, and will also include a number of key actions and indicators for future monitoring purposes.
- 6.3 There have been some issues concerning the availability and robustness of data required for this report, which has been highlighted at relevant points in the report, and summarised in the previous chapter. This will be a matter for consideration in developing the Authority's monitoring systems in preparation for future monitoring reports, and monitoring in general.

# **APPENDIX 1**

# **Summary of Core Output Indicators**

		1 2
BD1	Total amount of additional employment	299m <sup>2</sup> (all B8)
	floorspace – by type	
BD2	Total Amount of employment floorspace on	299m <sup>2</sup> (all B8)
	previously developed land – by type	
BD3	Employment land available – by type	2625m <sup>2</sup>
BD4	Total amount of floorspace for 'town centre'	Zero – no town centres
	uses	in National Park
H1	Plan period and housing targets	160 dwellings during
		2010-2025; based on
		adoption of Core
		Strategy in 2010
H2 (a)	Net additional dwellings – in previous years	158 dwellings over past
, ,		5 years
H2 (b)	Net additional dwellings - for the reporting year	13 dwellings
H2 (c)	Net additional dwellings – in future years	Estimate of 10 dwellings
H2 (d)	Managed delivery target	
Н3	New and converted dwellings – on previously	100% (13 dwellings)
	developed land	, , ,
H4	Net additional pitches (Gypsy and Traveller)	No data available
H5	Gross affordable housing completions	Zero
H6	Housing quality –Building for Life Assessments	No data available
E1	Number of planning permissions granted	Zero
	contrary to Environment Agency advice on	
	flooding and water quality grounds	
E2	Change in areas of biodiversity importance	Negligible (+0.31%)
E3	Renewable energy generation	11 permissions granted
		for solar panels
M1	Production of primary land won aggregates by	No data available
	mineral planning authority	
M2	Production of secondary and recycled	No data available
	aggregates by mineral planning authority	
W1	Capacity of new waste management facilities by	No data available
	waste planning authority	
W2	Amount of municipal waste arising, and	No data available
	managed by management type by waste	
	planning authority	

# **Schedule of saved policies**

# Hampshire County Structure Plan 1996-2011(Review)

(Adopted March 2000)

The Hampshire County Structure Plan ceased to have effect from 27 September 2007 with the exception of the following saved policies which are saved and **remain in force** until superseded by the adoption of the new South East England Regional Spatial Strategy.

Policy	Policy Title / Purpose
Number	
G1	Location of Strategic Gaps
G2	Location of Strategic Gaps
G4	Purpose of South West Hants. Green belt
MDA2	West of Waterlooville specifications
EC6	Conditions for development at Dibden Bay
T5	Planning permission conditional on meeting planning requirements
T11	Safeguarding land for South Hants. Rapid Transit
T14	List of safeguarded SE Hants transportation schemes
T15	Safeguarding land for Winchester park-and-ride
T16	List of transportation schemes safeguarded in the Southampton
	Strategy Area
T17	A326 improvement safeguarded in the New Forest Strategy Area
T18	List of transportation schemes safeguarded in Basingstoke Strategy
	Area
T19	List of Transportation schemes safeguarded in the NE Hants.
	Strategy Area
T20	List of transportation schemes safeguarded in the Andover Strategy
	Area
T21	Safeguarding transport schemes in the Route Strategy Proposals
H1	Provision of 94,290 dwellings, 1996-2011
H2	Provision of 80,290 dwellings, by district
H3	Dwelling provision by the four Major Development Areas
H4	Housing reserve distribution and release mechanism
E7	Restrictions on development within or adjacent to AONBs
E14	Preservation of local and national archaeological sites and
	monuments
E15	restriction on development affecting Parks and Gardens of Special
	Historic Interest including those on County Council Register
E16	Criteria to guide development so as to ensure no harm to historic
	towns and villages
E17	LPAs to encourage development which enhances historic towns and
	villages

# New Forest District Local Plan First Alteration (Adopted 2005)

The following policies are <u>saved and remain in force</u> (until superseded by the Authority's Core Strategy), but the supporting text to these no longer has development plan status.

Policy	Policy Title / Purpose
Number	
DW-E3	Infrastructure
DW-E5	Recycling
DW-E12	Protection of landscape features
DW-E13	Protection of historic street and footpath patterns
DW-E14	Crime prevention
DW-E15	Access for impaired or restricted mobility
DW-E16	Shopfronts
DW-E17	Advertisements
DW-E18	Alterations, extensions and repairs to listed buildings
DW-E19	Demolition of listed buildings
DW-E21	Change of use of listed buildings
DW-E22	Exceptional development to retain listed buildings
DW-E23	New development in Conservation Areas
DW-E24	Demolition in Conservation Areas
DW-E25	Shopfronts in Conservation Areas
DW-E26	Advertisements in Conservation Areas
DW-E27	Development affecting archaeological sites
DW-E28	Archaeological field assessment
DW-E29	Historic landscapes
DW-E32	Strategic Gaps
DW-E44	Minimising conflicts with polluting sources
DW-C1	Coastal development
DW-C2	Restricted uses on coastline sites
DW-C4	Coastal protection works
DW-C5	Development requiring coastal works
DW-C7	Coastal land reclamation
DW-C9	Coastal car parks
DW-C11	Marinas and moorings
DW-F1	Developers' obligations
NF-E1	Control of development
NF-E3	Loss of grazing land
NF-E6	Advertisements in the New Forest
NF-H1	New residential development in the New Forest
HF-H4	Replacement dwellings in the New Forest
NF-H5	Outbuildings in the New Forest
NF-H9	Caravans in the New Forest
NF-H10	Replacement of residential caravans or mobile homes in the New Forest

Policy Number	Policy Title / Purpose
NF-B1	Agricultural development in the New Forest
NF-B4	Redevelopment of established employment sites in the New Forest
NF-B5	Extensions to employment premises in the New Forest
NF-B6	Retention of existing employment in the New Forest
NF-TM1	New Hotels in the New Forest
NF-TM2	Retention of existing hotel accommodation in the New Forest
NF-TM3	Bed and breakfast accommodation in the New Forest
NF-TM4	Extensions to hotels in the New Forest
NF-TM5	Holiday parks and camp sites in the New Forest
NF-TM6	Relocation of camp sites in the New Forest
NF-TM7	Extensions to holiday parks and camp sites in the New Forest
NF-TM8	Up grading of holiday park facilities in the New Forest
NF-TM9	Up grading of touring caravan and camp site facilities in the New Forest
NF-TM10	Visitor attractions in the New Forest
NF-S1	Retail development in the defined New Forest villages
NF-S2	Non-retail development in shop premises in defined New Forest villages
NF-S4	Shop extensions outside the defined New Forest villages
NF-S5	Loss of rural shops in the New Forest
NF-S6	Amusement centres in the New Forest
NF-F1	Food and drink premises in defined New Forest villages
NF-F2	Food and drink premises outside defined New Forest villages
NF-F3	Loss of public houses in the New Forest
NF-R1	Recreational uses in the New Forest
NF-R2	Development ancillary to recreation uses in the New Forest
NF-R3	Outdoor recreation facilities for local needs in the New Forest
NF-R4	Indoor recreation for local needs in the New Forest
NF-R5	Commercial riding establishments in the New Forest
NF-R6	Recreational horse keeping in the New Forest
NF-R7	Stables and field shelters in the New Forest
NF-R8	Maneges in the New Forest
NF-P1	Schools in the defined New Forest villages
NF-P3	Redundant schools in the New Forest
NF-P9	New utility infrastructure in the New Forest
BE-1	Beaulieu Village
CA-1	Calshot Activities Centre
PP-1	Paultons Park
TA-1	Tatchbury Mount
AH1	Affordable housing in defined built up areas and settlements
AH2	Affordable housing in rural areas and small settlements
DW-E1	General development criteria
DW-E6	Requirement for landscape scheme

Policy Number	Policy Title / Purpose
DW-E7	Content of landscape scheme
DW-E8	Trees
DW-E9	Hedgerows
DW-E10	Private open space
DW-E11	Areas of special character
DW-E35	River valleys
DW-E38	Locally designated sites
DW-E39	Nature Conservation Interest
DW-E40	New sites of nature conservation value and enhancement of existing
DW-E41	Protected Species
DW-E43	Control of Pollution
DW-E45	Developments involving hazardous substances
DW-E47	Development on other safeguarding consultation zones
DW-E49	River and coastal flooding
DW-E50	Drainage
DW-T1	A326 improvements
DW-T2	A35 Totton/Redbridge
DW-T3	Totton western bypass
DW-T4	Roadside facilities
DW-T5	Public Transport infrastructure
DW-T6	Freight sites and routes
DW-T7	Location of new development
DW-T8	Access, safety and traffic management requirements
DW-T9	New car parking provision on development sites and elsewhere
DW-T10	New and improved footpaths and cycleways
DW-T11	Safeguarding proposed footpaths and cycleways
DW-T12	Protection of existing and proposed public rights of way
DW-T13	Contributions to footpaths, cycleways and bridleways
DW-T14	Improvements to footpaths, cycleways and bridleways
DW-R1	Protection of public open space
DW-R2	Protection of private or education authority recreational facilities
DW-R3	Open space contributions
DW-R4	Retention of recreational buildings
DW-P1	Water and waste water infrastructure
DW-C6	Coastal erosion
DW-C8	Pedestrian and vehicular coastal access
DW-C10	Beach huts
NF-E2	Defined New Forest villages
NF-E4	Landscape character of the New Forest
NF-E5	Design of new development in the New Forest
NF-H2	New housing within the defined New Forest villages
NF-H3	Extensions to dwellings in the New Forest
NF-H6	Dwellings for agricultural or forestry workers in the New Forest

Policy Number	Policy Title / Purpose
NF-H7	Removal of agricultural occupancy conditions in the New Forest
NF-H8	Affordable housing for local needs in the New Forest
NF-B2	New employment uses in the New Forest (including farm diversification)
NF-B3	New employment development in defined New Forest villages
NF-TM11	Farm diversification schemes
NF-S3	Retail development outside the defined New Forest villages
NF-P2	Schools outside the defined New Forest villages
NF-P4	Health and social services facilities in the New Forest
NF-P5	Care homes in the defined New Forest villages
NF-P6	Care homes outside the defined New Forest villages
NF-P7	Community facilities in the New Forest
NF-P8	Loss of community facilities in the New Forest
NF-P10	Telecommunications in the New Forest
NF-RB1	Re-use of buildings in the New Forest
HD-18	Dibden Distributor Road

Test Valley Borough Local Plan (Adopted 2006)

All policies remain in force until 2009

# **Salisbury District Local Plan**

The following policies <u>remain in force</u> (until superseded by the Authority's Core Strategy), but the supporting text to these no longer has development plan status.

G1	General principles for development policies
G2	General criteria for development
G3	The water environment
G5	Water Services
G7	The water environment
G8	The water environment
G9	Planning Obligations
G10	Enabling Development
G12-G13	MOD land
D1-D3	General townscape
D4-D6	Salisbury Townscape
D8	Public Art
H1	Housing (district wide)
H2 D, E, F	Housing (Salisbury)
H3	Housing (Old Man. Hosp)
H4	Housing (E. Chequers)
H5	Housing (Salt Lane car park)
H6	Housing (Brown St Car Park)
H7	Housing (Salisbury)
H8	Housing (Salisbury)
H9	Housing (Amesbury)
H10	Housing (Dinton)
H11 A	Housing (Downton Wick Lane)
H12	Housing (MOD Durrington)
H14	Housing (Tisbury)
H15	Housing (Bulbridge)
H16	Housing (Policy Boundaries)
H17	Important Open Spaces
H18	Amenity open space
H19	Housing restraint areas
H20	Special restraint areas
H21	Special restraint areas
H22	Application of Housing Policy Boundaries
H23	Land outside Housing Policy Boundaries
H24	Housing for the elderly
H25	Affordable housing
H26	Rural exceptions
H27	Housing for Rural Workers
H28	Housing for Rural Workers
H29	Housing for Rural Workers
H30	Replacement Dwellings and Extensions in the Countryside

H31	Replacement Dwellings and Extensions in the Countryside
H32	Mobile Homes
H33	Accommodation for Dependent Persons
H34	Gypsy Sites
E1	Employment – Old Sarum site
E2	Employment- London Rd site
E3	Employment –Salisbury Central Area
E4	Employment – Salisbury Chequers
E5	Employment – Brown St
E6	Employment – Old Manor Hospital
E7	Employment – Southampton Rd
E8	Employment- Amesbury and northern employment allocations
E10	Employment- Dinton
E12	Employment –Mere
E14A	Employment –Tisbury
E14B	Employment –Tisbury
E16	Employment – General
E17	Employment – General
E18	Employment –Special Restraint Areas
E19	Employment in the countryside
E21	Employment in the countryside
CN1-CN24	Conservation policies
C2	The rural environment
C3	The rural environment
C4	Landscape Conservation
C5	Landscape Conservation
C6	Landscape Conservation
C7	Landscape Conservation
C8	Landscape Conservation
C9	Loss of woodland
C11	Nature Conservation
C12	Development Affecting protected species
C13	Enhancement of retained wildlife habitat sites in developments
C14	Features of geological or geomorphological importance
C15	Nature Conservation
C16	Local Nature Reserves
C17	Nature Conservation
C18	Nature Conservation
C19	Best agricultural land
	Development essential to meet the need of agricultural, forestry and
C20	horticulture
C21	Farm diversification
C22	Change of Use & Conversion of Buildings
C23	Change of use of large houses in the countryside
C24	Extensions to buildings in the countryside

HA1	Development in the New Forest
HA2	Housing within the New Forest Villages
HA3	Commoner's dwellings
HA4	Replacement of existing dwellings in the New Forest
HA5	Small-scale business development in the New Forest
HA6	Extensions or redevelopment of existing business premises
HA7	Change of use of buildings
HA8	Indoor sports and recreation facilities
HA9	Outdoor recreation facilities
HA10	Golf courses in the New Forest
HA11	Riding establishments
HA12	Private non-commercial stables
HA13	Tourist attractions
HA14	New hotels in the New Forest
HA15	Change of use of buildings to hotel, B&B, guest house or self-
	catering accommodation
HA16	Holiday chalet accommodation
S1	Primary Frontages in Salisbury and Amesbury
S2	Secondary Shopping Areas in Salisbury and Amesbury
S3	Location of Retail Development
S5-S7	Salisbury
S9	Local shops
S10	Shopfronts
S11	Farm shops
TR18	Measures to assist motorcycling
R1A	Sports and leisure facilities
R1C	Recreation – General
R2-R3	Open Space Provision
R4	Indoor Community and Leisure Provision
R5	Protection of Existing Outdoor Facilities
R6	Urban Parks
R7	Dual use of educational facilities
R8-R13	New Sports and Recreation Provision
R14	New Leisure Provision
R15	Golf courses
R16	Developments With River Frontages And Public Access
R17	Public Rights of Way
R18	Public rights of way
R20	Allotments
TR1-7	General
TR8-9	Park and Ride
TR10	Brunel Link
TR11-17	District Wide Policies
TR20	A350 Shaftesbury Eastern Bypass
T1-3	Tourist Attractions and Facilities

T4	Tourist Accommodation
T6-9	Tourist Accommodation
PS1	Community Facilities
PS2	Community Facilities
PS3	Community Facilities
PS4	Education
PS 5	New education facilities
PS 6	Proposals for playgroups, childminding facilities and day nurseries
PS7	Telecommunications
PS8	Renewable Energy
PS9	Cemeteries

# Wiltshire and Swindon Waste Local Plan (Adopted 2005)

Most policies are now superseded by the Hampshire and New Forest Minerals and Waste Core Strategy (adopted June / July 2007) with only the following single policy **remaining in force**. All others expired in March 2008.

10 Waste Audits

# Wiltshire and Swindon Minerals Local Plan (Adopted 2001)

## No longer in force.

Most policies have been superseded by Hampshire and New Forest National Park Minerals and Waste Core Strategy. One policy previously remaining has now expired.

# Hampshire, Portsmouth and Southampton Minerals and Waste Local Plan (Adopted 1998)

## No longer in force.

(Entirely replaced by the Hampshire and New Forest National Park Minerals and Waste Core Strategy<sup>3</sup>.)

See 'Hampshire, Portsmouth, Southampton and New Forest National Park Minerals and Waste Core Strategy Development Plan Document'